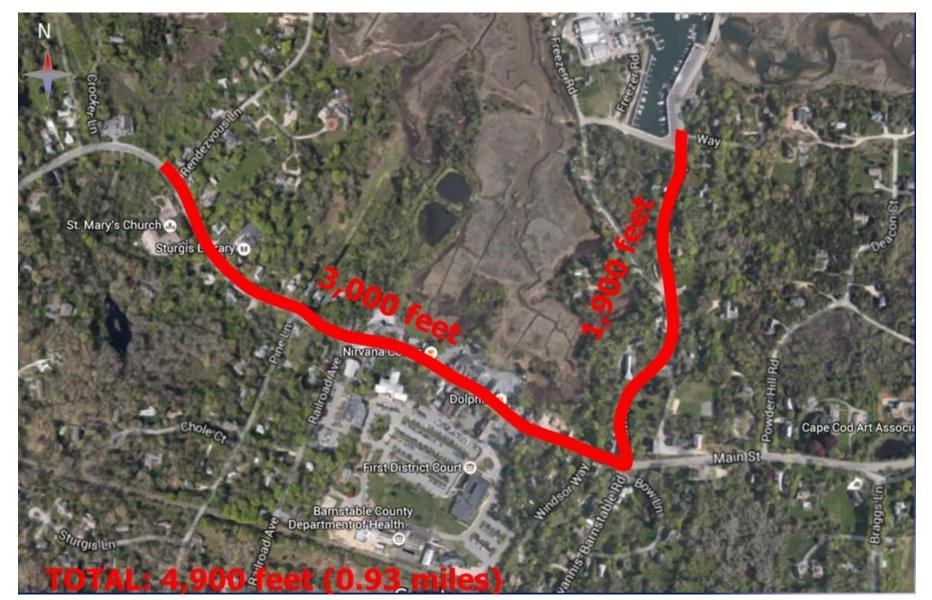
Barnstable Village Streetscape Project

Public Meeting May 30, 2018 Barnstable County Complex Harbor View Conference Room



Project Location



Project Objectives

- Improve pedestrian access and safety
 - Traffic calming
 - Sidewalks and crosswalks
- Update aging infrastructure
 - Pavement, curbs, drainage
- Enhance the streetscape
 - Street lights
 - Landscaping

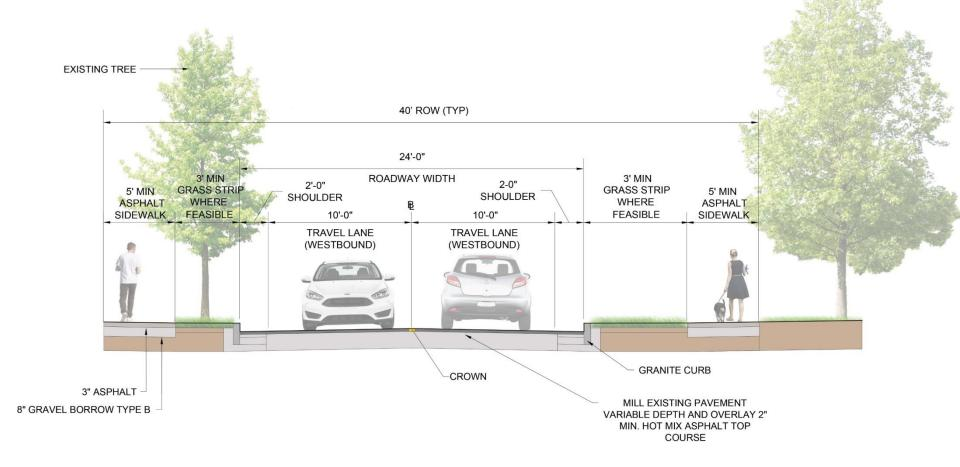
Preferred Options

- Special Features in Village Center
 - Brick sidewalks
 - Light poles similar to Courthouse style
 - White wooden wayfinding signs
 - Benches, etc.
 - Street trees where feasible
- Outside Village Center
 - Asphalt sidewalks
 - Existing street lights

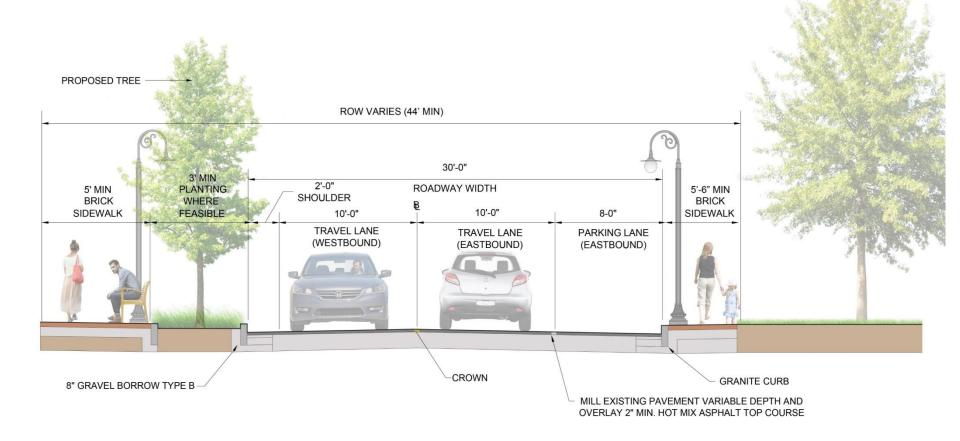
Preferred Options (cont.)

- Throughout project
 - Red brick-pattern stamped asphalt crosswalks
 - Some raised crosswalks
 - Some median islands
 - Granite curbs
 - 10-foot travel lanes with 2-foot shoulders
 - On-street parking where appropriate

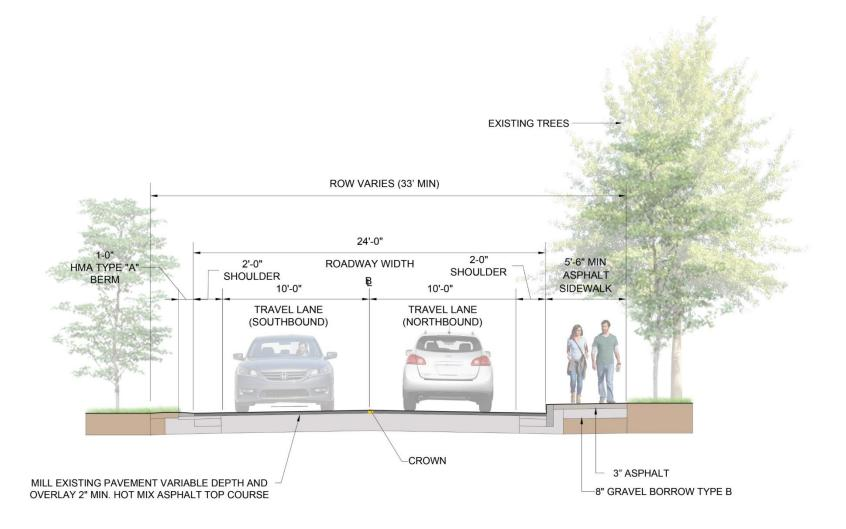
Typical Section – Main Street Outside Village Center



Typical Section – Main Street Within Village Center



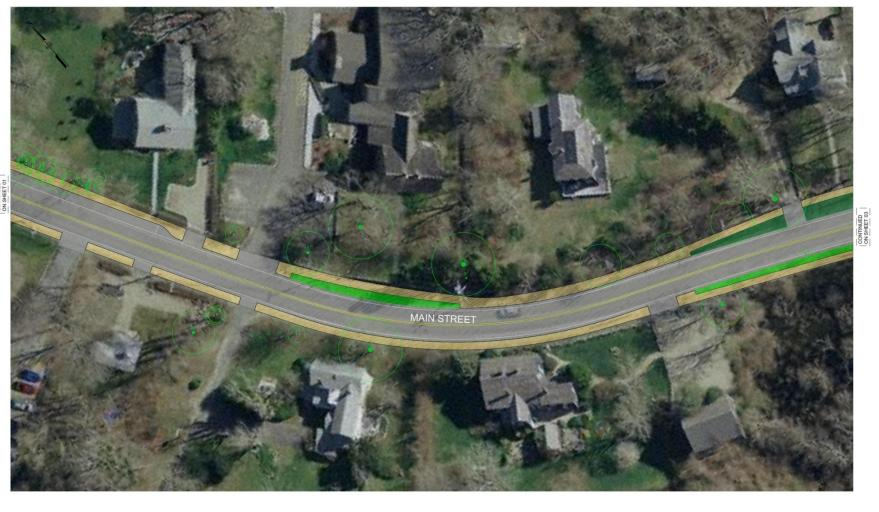
Typical Section – Millway





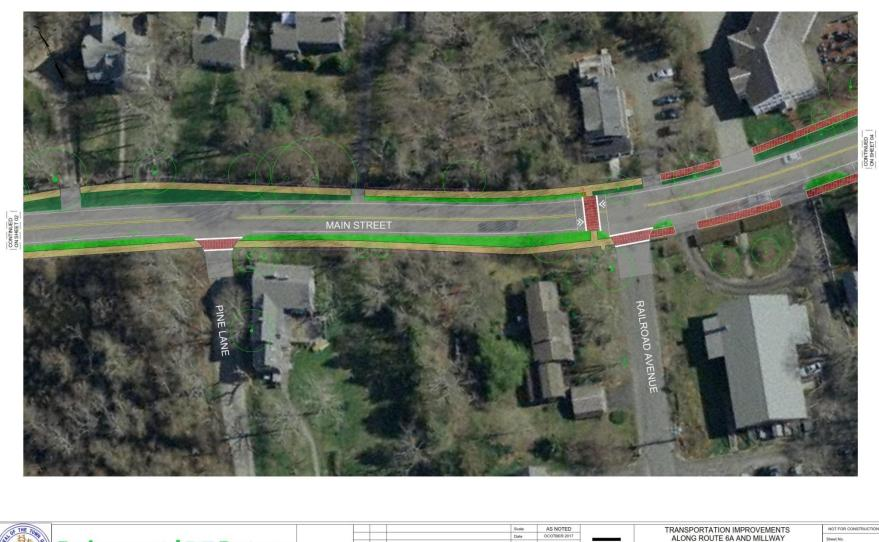


			Scale Date Job No. Designed by	AS NOTED OCOTBER 2017 271-1607	THIS LINE IS ONE INCH	TRANSPORTATION IMPROVEMENTS ALONG ROUTE 6A AND MILLWAY BARNSTABLE, MASSACHUSETTS	NOT FOR CONSTRUCTION Sheet No.
_			Drawn by Checked by		AT FULL SCALE ON A 22" X 34" DRAWING	CUT SHEET - 01	01
 MARK	DATE	DESCRIPTION	Approved by				





		Scale Date Job No. Designed by	AS NOTED OCOTBER 2017 271-1607	THIS LINE IS ONE INCH	TRANSPORTATION IMPROVEMENTS ALONG ROUTE 6A AND MILLWAY BARNSTABLE, MASSACHUSETTS	NOT FOR CONSTRUCTION Sheet No.
MARK	ATE DESCRIPTION	Drawn by Checked by Approved by		LONG WHEN PLOTTED AT FULL SCALE ON A 22" X 34" DRAWING	CUT SHEET - 02	02





				Scale	AS NOTED		TRANSPORTATION IMPROVEMENTS	NOT FOR CONSTRUCTION	1
				Date	OCOTBER 2017		ALONG ROUTE 6A AND MILLWAY	Sheet No.	L
				Job No.	271-1607		BARNSTABLE, MASSACHUSETTS	The second se	Ĺ
				Designed by		THIS LINE IS ONE INCH		00	L
				Drawn by		AT FULL SCALE ON A		03	L
				Checked by		22" X 34" DRAWING	CUT SHEET - 03	•••	L
	MARK	DATE	DESCRIPTION	Approved by		1			
_		-							



MARK DATE DESCRIPTION

Job No.

Designed by

Drawn by

Checked by

Approved by

271-1607

LONG WHEN PLOTTED AT FULL SCALE ON A 22" X 34" DRAWING

Sheet No. 04

CUT SHEET - 04

MASS. 1639.

ED MAY

Environmental 2 Partners



BARNSTABLE,	Environmental 🚧 Partners
TOO 1639. 168	A partnership for engineering solutions.


LLWAY Sheet No.
ISETTS
05
00







CONS WHEN CONSTRAINTY CONSTRAINTY				Scale Date Job No.	AS NOTED OCOTBER 2017 271-1607	THIS LINE IS ONE INCH	TRANSPORTATION IMPROVEMENTS ALONG ROUTE 6A AND MILLWAY BARNSTABLE, MASSACHUSETTS	NOT FOR CONSTRUCTION Sheet No.
	MADK	DATE	DESCRIPTION.			AT FULL SCALE ON A	CUT SHEET - 07	07





			Scale	AS NOTED		TRANSPORTATION IMPROVEMENTS	NOT FOR CONSTRUCTION
			Date	OCOTBER 2017	1000	ALONG ROUTE 6A AND MILLWAY	Sheet No.
			Job No.	271-1607		BARNSTABLE, MASSACHUSETTS	
			Designed by		THIS LINE IS ONE INCH		00
			Drawn by		AT FULL SCALE ON A		08
			Checked by		22" X 34" DRAWING	CUT SHEET - 08	••
MARK	DATE	DESCRIPTION	Approved by				



Construction Protocols

- 7am-5pm Mon-Fri, Labor Day to Memorial Day weekend
- Special permission needed for night/ weekend/ holiday work
- Police detail with at least one lane open at all times
- Coordination with Fire Dept., Village Association
- Access to businesses and residences at all times except for brief scheduled driveway work

Next Steps

- Complete design Summer 2018
- Bidding/contract Summer 2018
- Construction Fall 2018, Spring 2019, Fall 2019 (if needed)
- Schedule contingent on approvals/permits, funding, favorable bids, and other factors

Questions